EOxServer Accessing Large Archives of Earth Observation Data Online



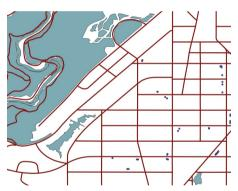
- Earth Observation & Standards
- EOxServer
- Web Mapping



OGC Standards

- WMS
- WFS
- WCS
- EO Application Profile

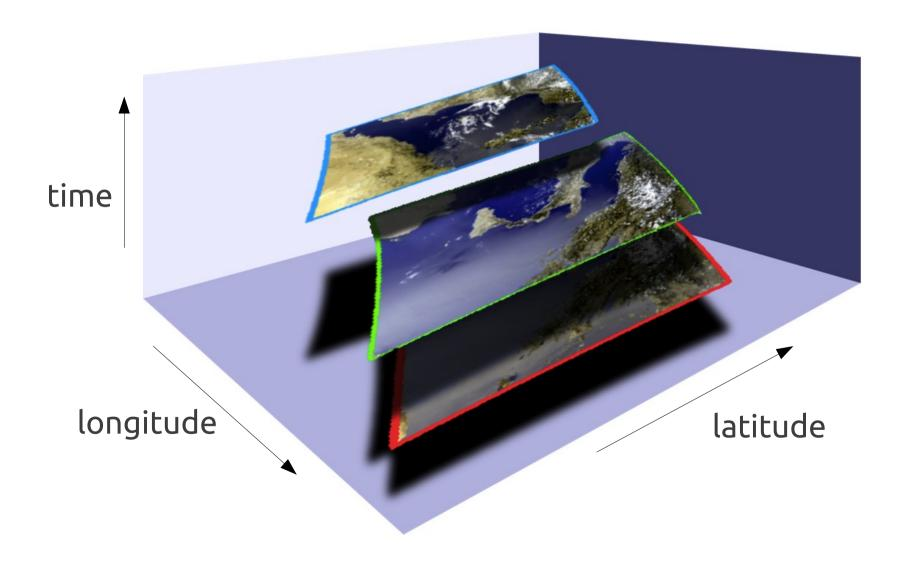






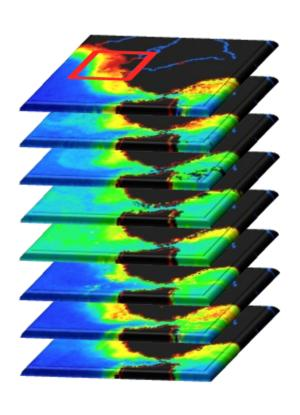


Identification of EO data






"Traditional" approach



- Catalog Service:
 - Area of Interest/Time of Interest (AOI/TOI) → List of files
- Per image:
 - FTP download
 - Waiting ...
 - Crop
 - "Throw away" the rest



EO-WCS improvements

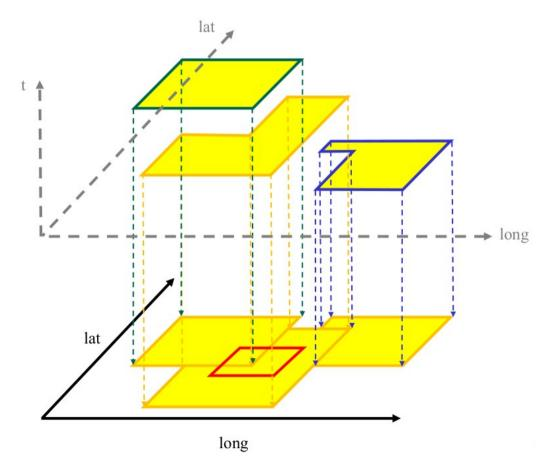


- GetCapabilities
 - List of available coverages
- DescribeEOCoverageSet
 - AOI/TOI → List of IDs
- per ID
 - GetCoverage with customized:
 - Area of interest
 - Time of interest
 - Format



EO-WCS

- RectifiedGridCoverage
- ReferenceableGridCoverage
- Stitched Mosaic
- Dataset Series
- DescribeEOCoverageSet







EOxServer Open Source Stack

http://eoxserver.org





















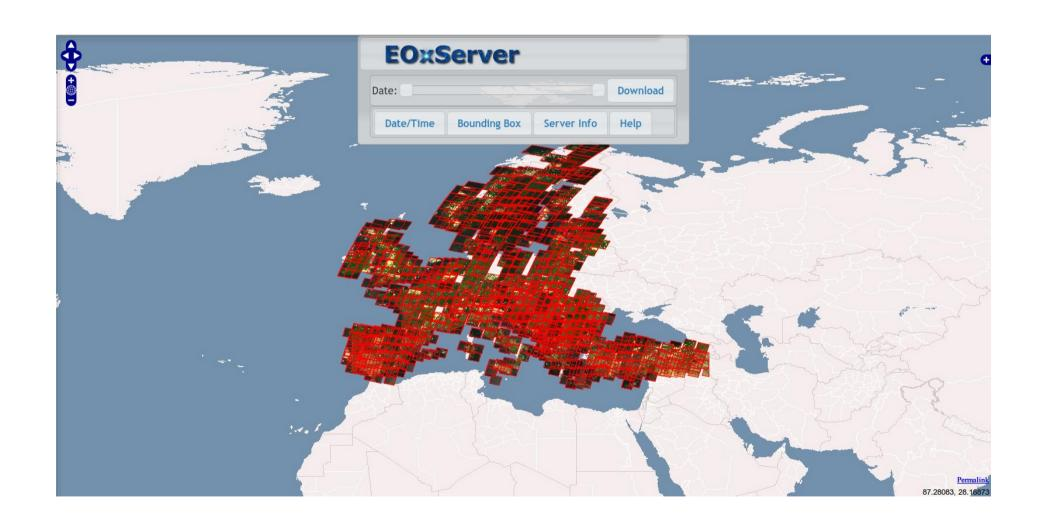




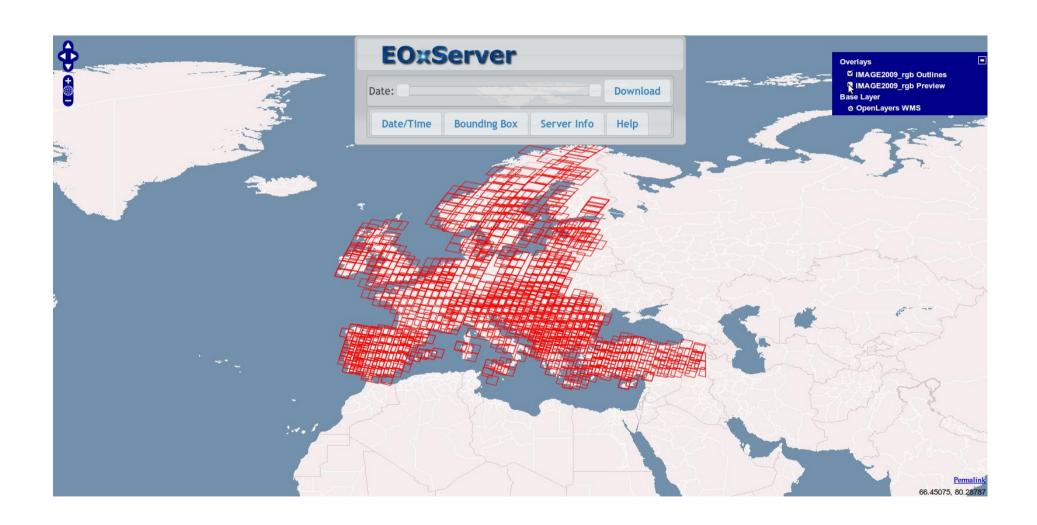


Web Mapping?









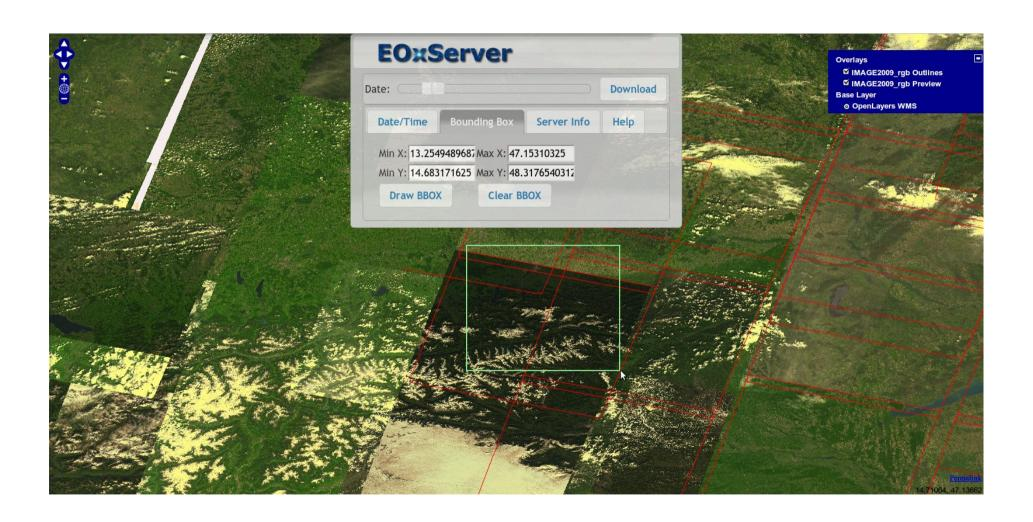



















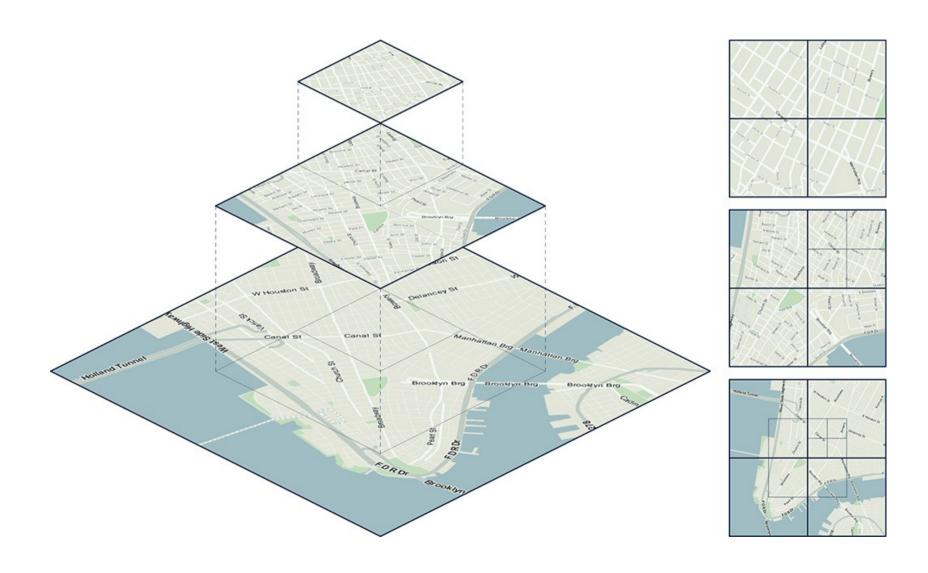
WebGL Cube







Tile Cache / WMTS





Tile Cache / WMTS

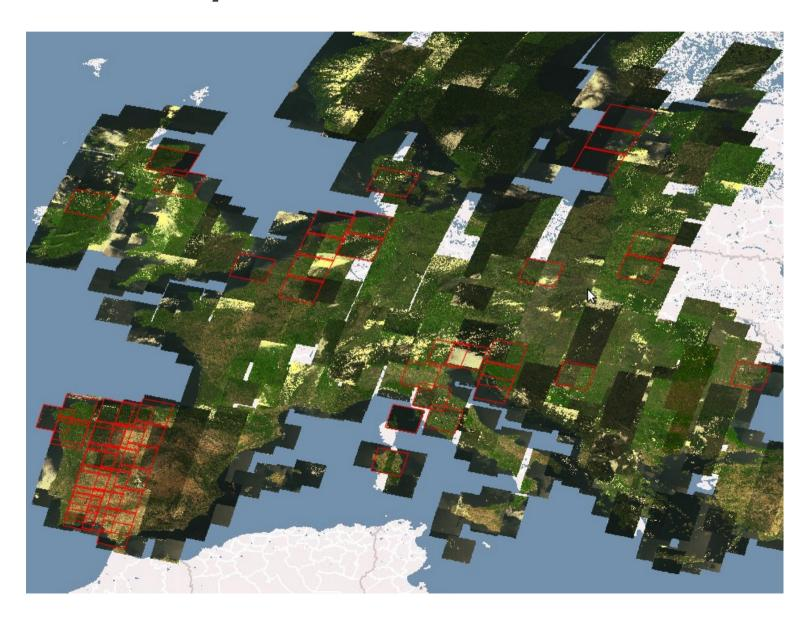
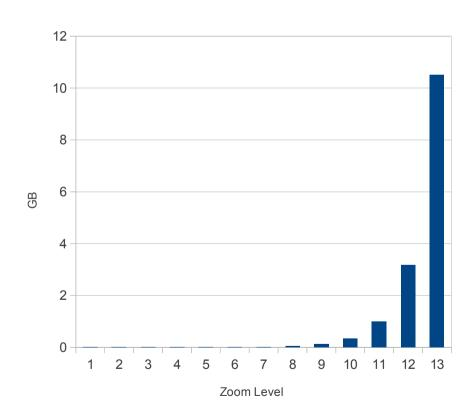




IMAGE2009 example

Disk Usage per Zoom Level



- 13 Zoom Levels: ~16 GB
- Original data: ~ 330 GB





EOxServer's mission is to provide an **open**source software framework to **ease** the
online provision of big earth observation
data archives via **open standard** services for
efficient exploitation by users.